

# Development of MPA network in Latvia – role of MSP and plans for further investigations

Ingrīda Puriņa

Senior researcher, Latvian Institute of Aquatic Ecology









# Development of Marine Protected Areas (MPA) in Latvia

Important Bird Areas

 Marine theritories of National Parks and Reserves





## Development of Marine Protected Areas (MPA) in Latvia

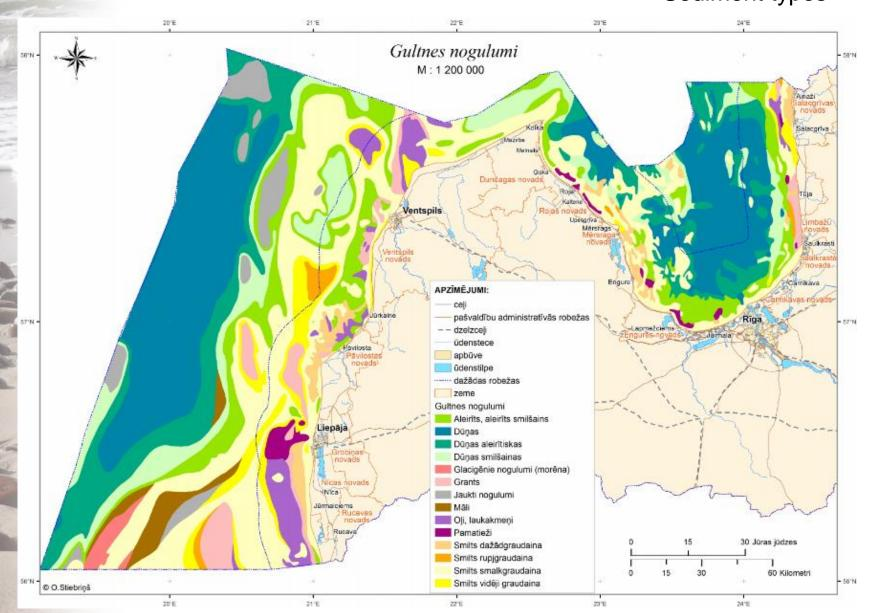


- 7 protected areas
- Established in 2010
- Natura 2000 sites
- Birds migrations, wintering, feeding and moulting areas
- Geological features
- Fish spawning grounds
- Macroalgal beds





#### Sediment types






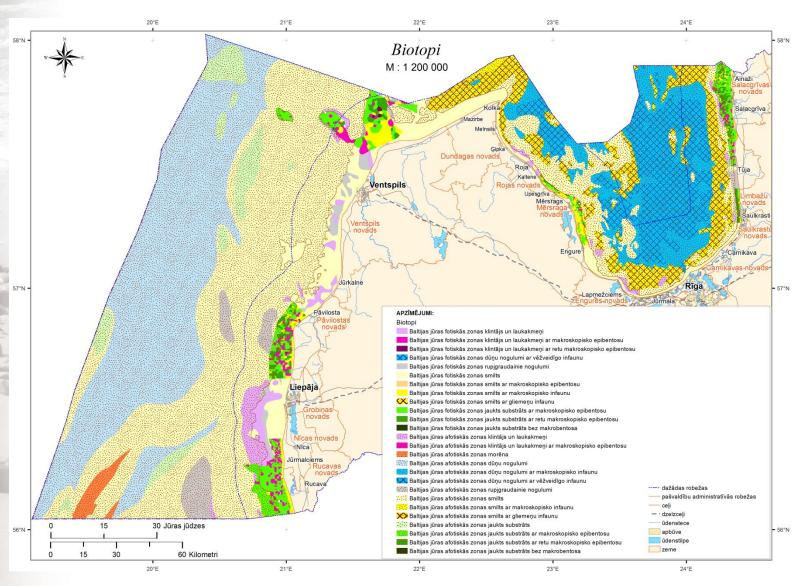


Photo- J.Aigars



### Representativeness and connectivity of MPAs






### Threats and risks of MPAs

- Eutrophication- decreased light penetration
- Increased wind and wave action- increased turbidity

Invasive species- active predation



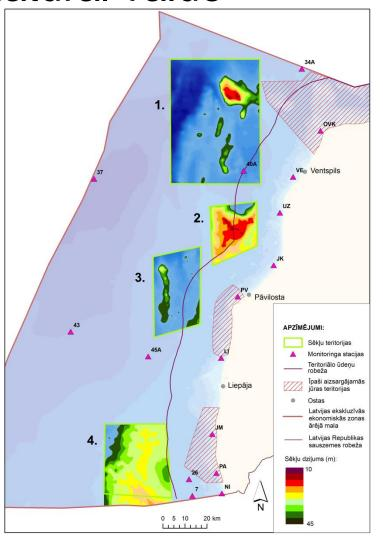




### MSP and MPAs: identification of research areas with unknown natural value

Elevated sandbanks (??)
 in the deeper areas


 Potential wind-, wave energy, oil extraction or aquaculture sites?





### Investigations of areas with unknown natural value

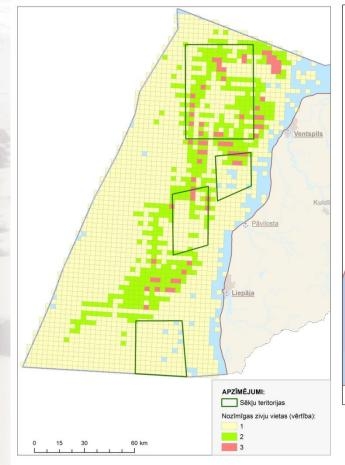
- Hard substrates
- Baltic Sea aphotic reefs with rich macrofauna
- Rich Mytilus trossulus stands

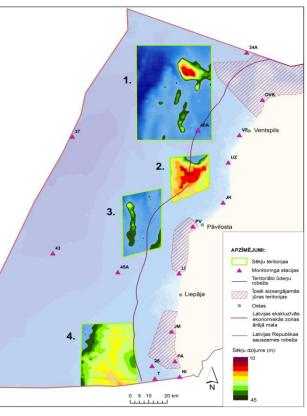




### Investigations of areas with unknown natural value

- Increased fishing activities around the reefs
- "Source" communities for coastal biotopes?

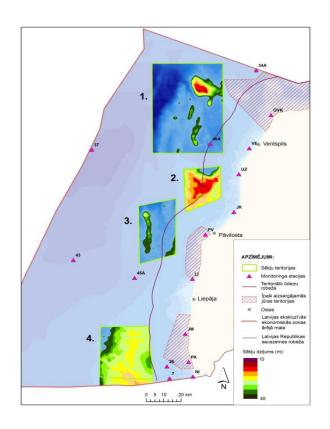






### Further development of MPAs in EEZ

- Connectivity between offshore and coastal biotopes?
- Protection status?
- Are we protecting "sink"communities and overexploiting "source" communities?
- MSP in action- can there be potential conflicts between fisheries and MPA?





### Thank you for attention!

